## Overall Transportation BG Plan Project Identifier:

Roadway Project

SE Inner Loop - SH 29 To Southwestern Blvd

Location:

Project Description: Reconstruction of SE Inner Loop from SH 29 To Southwestern Blvd.

Issue Addressed: Mobility, Bottleneck, Economic Development

This section is a portion of the Bypass around the southside of Georgetown and connects I-35 with Sam Houston Ave. This project will provide construction ready plans for Phase 1 of the widening of SE Inner Loop from a 2-lane undivided roadway to a 4-lane divided facility.

**Proposed Roadway:** Widening to 5 Lanes

Right of Way Acquisition:

Yes

Anticipated 2035

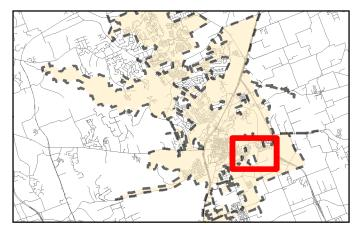
63,000 Vehicles

Average Daily Traffic:

**Functional** Minor Arterial

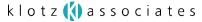
Classification:

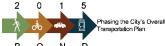
Anticipated Start Date: 2024
Anticipated End Date: 2026



**EORGETOWN** 







## Overall Transportation BU Plan Project Identifier:

Roadway Project

SE Inner Loop - Southwestern Blvd To IH 35

Location:

Reconstruction of SE Inner Loop from Southwestern Blvd To IH 35. **Project Description:** 

Mobility, Bottleneck, Economic Development Issue Addressed:

This project will provide construction ready plans for widening SE Inner Loop from a 2-lane undivided roadway to a 4lane divided facility.

Proposed Roadway: Widening to 6 Lanes

Right of Way Acquisition:

Yes

Anticipated 2035

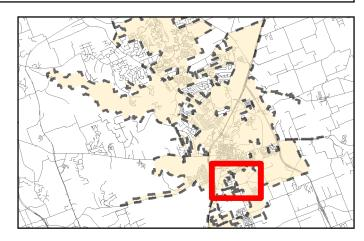
Average Daily Traffic:

92,000 Vehicles

**Functional** 

Freeway Classification:

Anticipated Start Date: 2025 Anticipated End Date: 2026



**JEORGETOWN** 



